Fenny Bentley Parish Statement (draft)



Photo needed here

Fenny Bentley is located to the west of the A515, providing it with good access to Ashbourne 2 miles to the south. The Conservation Area was designated in 1997 and describes the village as one of the most southerly villages in the National Park. The village has a surface flowing stream 'Bentley Brook' running to the south, 'the village's name is derived from 'fennig' meaning 'marshy' and 'beonet' and 'leah' which signify a 'bent-grass clearing'.' (Conservation Area Appraisal).

Fenny Bentley is located within the slopes and valleys with woodland area of the Derbyshire Peak Fringe as described within the Peak District Landscape Characteristic Assessment (LSAP 2009).

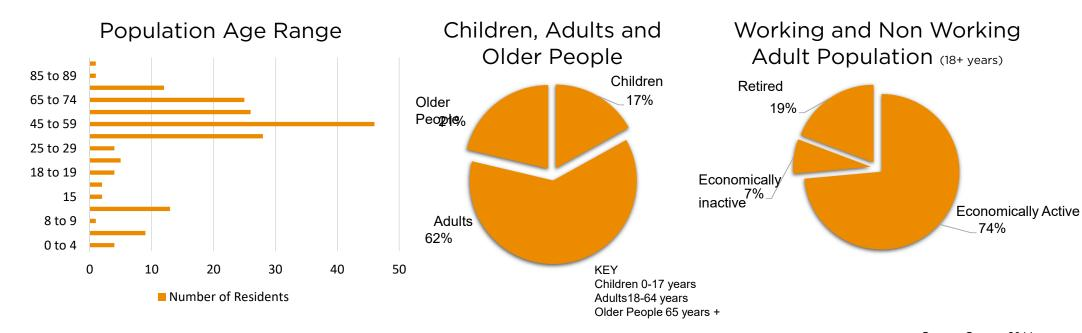
Fenny Bentley Parish Statement (draft)



Community aspirations



Population and Demographics

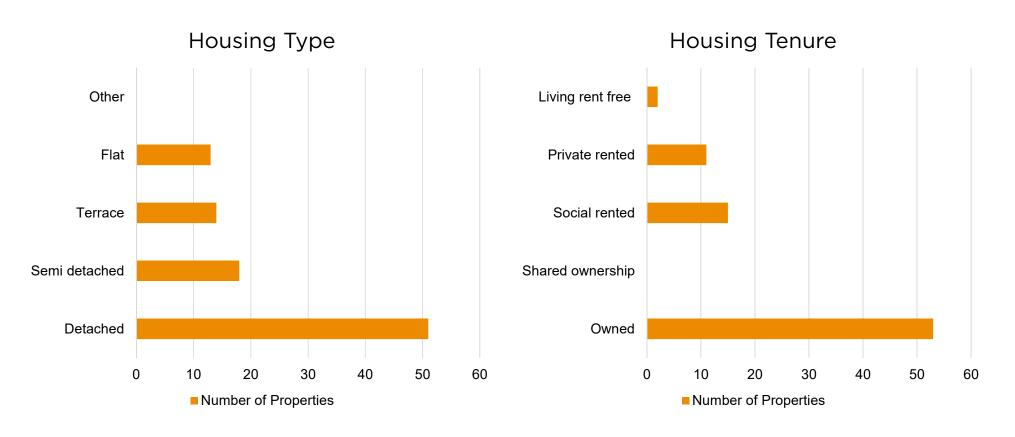


Source: Census 2011

The parish has a population of 183 residents (2011 census).



Housing

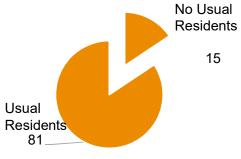


Source: Census 2011



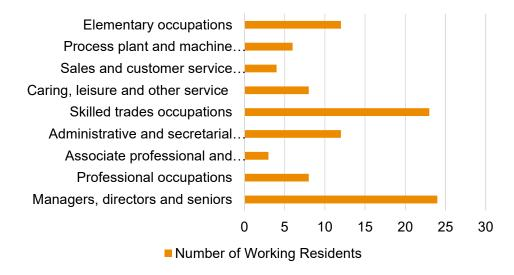
Residency

Occupancy of Properties



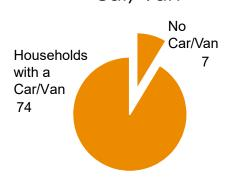
Employment

Occupations of Working Adults



Car/ Van Ownership

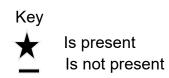
Households with a Car/Van



Source: Census 2011



Settlement Amenities





Public Transport

Service	Route	Bus Company	Days	Frequency
441/442	Buxton—Ashbourne	High Peak	Mon-Sat	Btwn 08:11—19:41 Approx. every 1-2 hours.
	No specific route but			
	operates around the			
	southeast area of the			
	Peak District and			Mon-Fri: Btwn 07:00-19:00
Derbyshire Connect	Derbyshire	Ashbourne Little Bus	Mon-Sat	Sat: Btwn 08:00-19:00

Source

https://www.derbysbus.info/times/timetables/



Access to Essential Services

	Service	Time in Minutes
Walking	General Practice	50-60
	Pharmacy	50-60
	Post Office	50-60
	Primary School	0-10
	Secondary School	60+
	Shop	50-60
Public Transport	General Practice	10-20
	Pharmacy	10-20
	Post Office	10-20
	Primary School	0-10
	Secondary School	20-30
	Shop/Supermarket	10-20

Source: Derbyshire County Council

Community

Regular coffee mornings, Fundraising events by the Fenny Bentley Initiative

Source: Parish Council

Planning

Over the last 5 years, 11 planning applications have been approved in the parish

Digital Presence

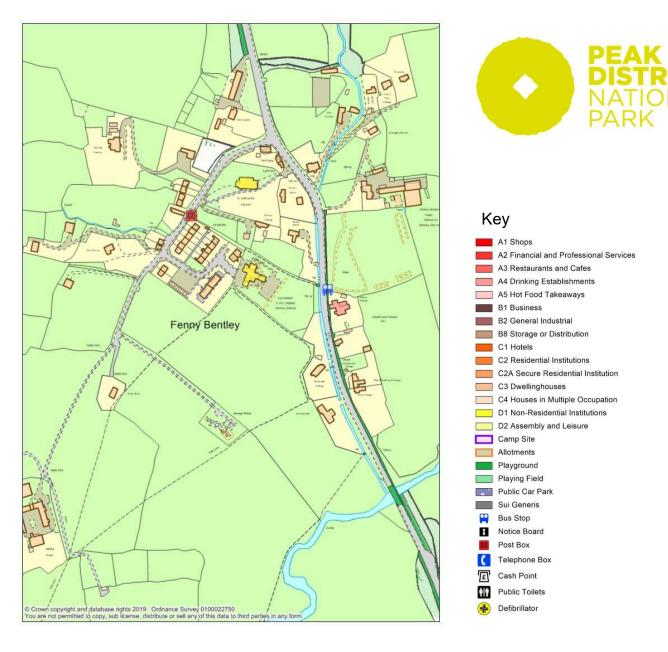
http://www.fennybentley.org.uk

Affordable Housing

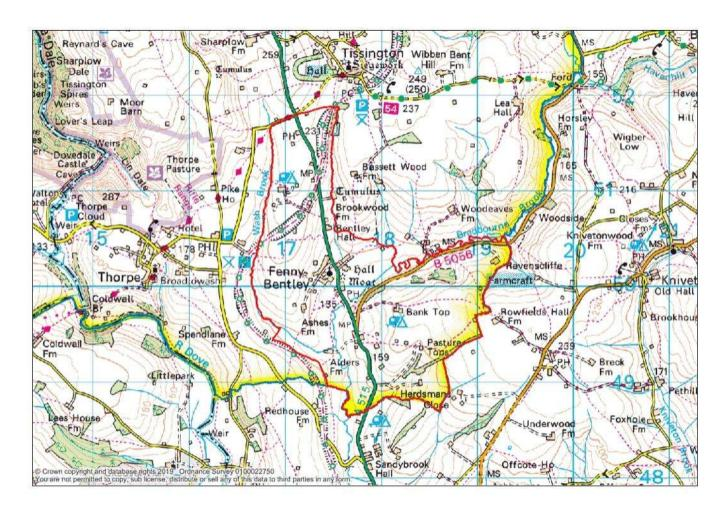
There are no plans to build affordable housing in the parish at present.

Fenny Bentley Parish Statement (draft)

Fenny Bentley Services



Fenny Bentley Parish Boundary





Fenny Bentley Parish Statement (draft)



Data sources

Peak District National Park Conservation Area Appraisals
Peak District National Park Landscape Strategy Action Plan (LSAP)
www.nomisweb.co.uk
Ordnance survey maps
Derbyshire Accessibility Assessment 2016, Derbyshire County Council
http://www.derbysbus.info/times/timetables/
http://www.fennybentley.org.uk